
Country Paper Bangladesh



Introduction

Bangladesh emerged as an independent and sovereign country in 1971 following a nine month war of liberation. It is one of the largest deltas of the world with a total area of 147,570 sq. km. With a unique communal harmony, Bangladesh has a population of about 152.51 million, making it one of the densely populated countries of the world. The majority (over 88%) of the people are Muslim. Over 98% of the people speak in Bangla. English, however, is widely spoken. The country is covered with a network of rivers and canals forming a maze of interconnecting channels. Being an active partner, Bangladesh plays vital role in the international and regional forum, particularly in the UN, Commonwealth and South Asian Association of Regional Cooperation (SAARC).

General Information

Official Name: The People's Republic of Bangladesh

Political system: Parliamentary democracy

Capital name: Dhaka

Time zone: GMT + 6 hours

Major cities: Dhaka, Chittagong, Khulna, Rajshahi, Sylhet, Barisal, Rangpur

Principal rivers:

Padma, Meghna, Jamuna, Brahmaputra, Teesta, Surma and

Karnaphuli.(total 310 rivers including tributaries).

Principal industries: Ready made garments, pharmaceuticals, cements, garment

accessories, chemicals, fertilizers, newsprint, leather and

leather goods, paper, sugar, jute, ship building.

Principal exports: Readymade garments, frozen foods (shrimps), leather, leather

products, jute, jute products, tea, ceramic, textile fabrics, home textile, chemical product, light engineering products

including bi-cycle.

Geography

Location: Between 20° 34' and 26° 38' north latitude and between 88° 01'

and 92°41' east longitude.

Boundary: North: India

West: India

South: Bay of Bengal East: India and Myanmar

Area: 56,977 sq. miles or 147,570 sq. km.

Territorial water: 12 nautical miles

Main seasons: Summer (March-May), rainy season (June-September) and winter (December-

February) Season

Climate variations:

Season	Tempe	rature	Rainfall	Relative humidity	
	maximum	minimum			
Pre monsoon	32.6°C	22.4°C	453 mm	74%	
Monsoon	31.5°C	25.5°C	1,733 mm	86%	
Post monsoon	30.5°C	21.4ºC	210 mm	80%	
Winter	26.5°C	13.9°C	44 mm	73%	
Annual	30.4°C	21.2ºC	203 mm	78%	

Principal

seasonal crops and fruits:

Paddy, jute, wheat, tobacco, pulses, oil seeds, spices, vegetables, jack-fruit, banana, mango, coconut, pineapple etc.

Natural

Natural gas, coal, lime, white clay, granite, glass sand.

resources:

Ports

Seaports: Seaports Chittagong and Mongla.

Dhaka, Chandpur, Barisal, Khulna,

Barisar, Kridina,

Inland river ports Sharishabari,

Narayanganj, Bhairab

Bazar, Ashuganj.

Airports: International airports Dhaka, Chittagong and Sylhet.

Chittagong, Jessore,

Domestic airports Sylhet, Cox's Bazar, Syedpur, Rajshahi and

Barisal.

Landports: Benapole, Teknaf,

Banglabandha,

Sonamasjid, Hilli,
Darshana, Birol,
Burimari, Tamabil,
Haluaghat, Akhaura,
Bibirbazar and Bhomra.

Geography

GDP total: \$112.00 bn (at current prices 2011-12)

GDP per capita: \$772 (at current prices 2011-12)

GDP growth rate (%): 6.32 (at constant prices 2011-12)

Total exports: \$24.287 bn (2011-12)

Total imports: \$35.44 bn (2011-12)

Total FDI: \$1.136 bn (2011), \$462.77 m (Jan-

June,2012)

Forex reserves: \$12.35 bn (Nov, 2012)

Currency: BDT (1 BDT=\$0.0121) (avg 2011-12)

Receipts

Name of	2008	2009	2010	2011	2012 (Million US \$)
the Year					
Receipt	89.23	84.20	80.50	87.40	49.60 (up to June
					2012)

Arrivals

Year	2005	2006	2007	2008	2009	2010	2011	2012 (June)
Arrivals	2,07,662	2,00,311	2,89110	4,67,332	11,71,716			

History of Bangladesh

Melting Pot of Civilization

Buddhism Hinduism Muslim








Muslim Civilization

Sixty Dome MosqueWorld Heritage Site




Buddhist Civilization

Paharpur

The World Heritage Site Largest at the foot of South Himalaya Buddhist Relics

Mainamati Buddhist Bihara

The largest Buddhist Seat of Learning





People and Lifestyle

Old-fashioned style
Wisdom
Smiling
Hospitable







Rangamati

Manmade Lake Indigenous People Waterfalls Scenic Beauty

Kharachari

Green Hills
Indigenous People
Alotila Cave
Waterfalls








Sundarbans

The largest Mangrove forest
Tiger, Wildlife, Avian Life,
Flora-fauna, Fisherman Community
Honey Collectors







Bandarbans

Green Hills Indigenous People Trekking

Chimbuk

Baga Lake







Rangamati

Manmade Lake
Indigenous People
Waterfalls
Scenic Beauty

Kharachari

Green Hills
Indigenous People
Alotila Cave
Waterfalls





Lawchara Reserve Forest

Wild life
Isolation
Scenic Beauty

Sylhet

Tea Tourism
Scenic Beauty
Indigenous People





Archeological Sites

Kantajee Temple

The ornate terracotta temple



Historical and Architectural Attractions

National Monument Savar National Assembly Complex Curzon Hall





Mainamati Buddhist Bihara

The largest Buddhist Seat of Learning





Muslim Civilization

Lalbagh FortHistory speaks

Ahsan Manjil
The pink palace





Wetland Tourism

Hile Haor Tangua Haor Hakaluki Haor

Special Interest

Craft & Metal Village at Savar Mirpur Zamdani Palli Tangail Handlooms Village Hancradfts Village at Sherpur







Coastal Tourism Products

Cox's Bazar
Saint Martin's Island
Inani Beach
Moheshkhali

Kuakata









Existing Market Segment (Purpose of visit)

India - Business, VFR

UK - NRB, Cultural holiday, business

USA - NRB, Cultural holiday, business

Canada - NRB, Cultural holiday, business

Japan - Holiday Makers, business

China - Business, Holiday Makers

Germany - Holiday Makers, Business

Australia - Holiday Makers, Business

Korea - Business

Malaysia - Business

Taiwan - Business

Foods of Bangladesh

Stories about Food History of Food, why are we special? **Simple Facts:**

- Fresh layer of Alluvial Soil from the Himalayas every year that offers the richest soil for our delicious crops
- Largest Variety of Seafood in the world
- Season of 400 types of Mangoes
- Every Festival is celebrated with a special dish



Land of Handloom Products

- Pit loom, handloom, hand-woven fabrics for upscale designers globally to use in their fashion lines
- Jamdani as a fabric for the International luxury home décor market
- Natural dye that makes clothes safe from cancer
- World of Fair Trade



Existing Market Segment (Purpose of visit)

India - Business, VFR

UK - NRB, Cultural holiday, business

USA - NRB, Cultural holiday, business

Canada - NRB, Cultural holiday, business

Japan - Holiday Makers, business

China - Business, Holiday Makers

Germany - Holiday Makers, Business

Australia - Holiday Makers, Business

Korea - Business

Malaysia - Business

Taiwan - Business

Uniqueness of Product

People & Lifestyle - Meet the people and meet the wisdom

Historical Attractions - Melting Pot of Civilization

Sundarbans

- Deltaic Swampy Forest saving Bangladesh

- Origin of Royal Bengal Tiger

North Bengal

- Heritage Higway

Dhaka

- City of the most varieties living in the world



Thank you